
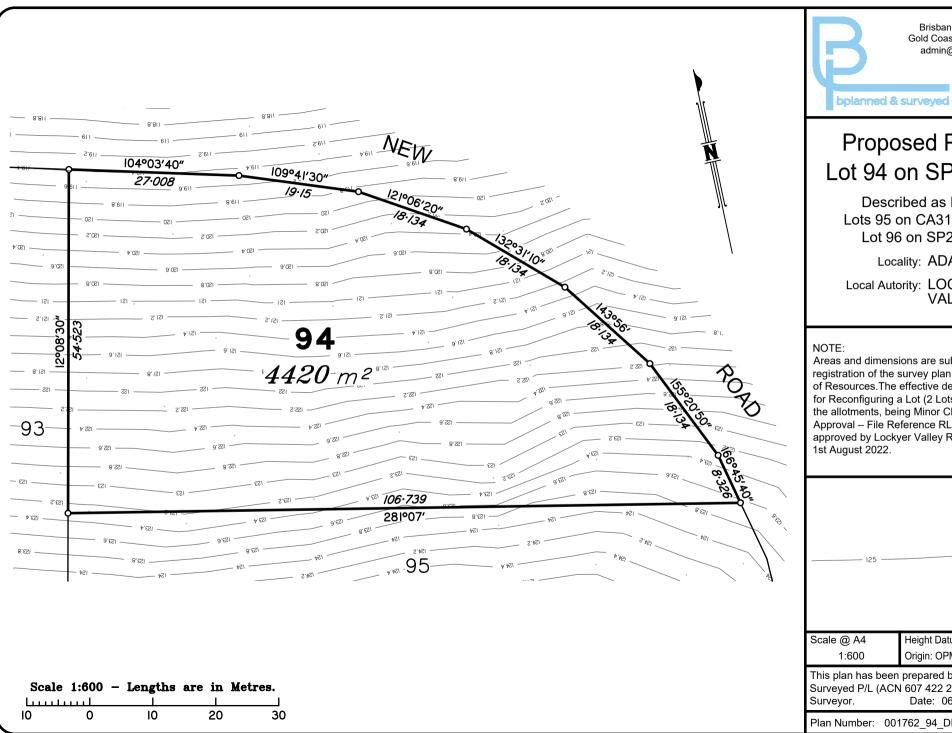


	$\begin{array}{c c c c c c c c c c c c c c c c c c c $	Brisbane P. 07 3161 1501 Gold Coast P. 07 5594 4469 admin@bsurveyed.com.au Town PLANNING SURVEYING DEVELOPMENT CONSULTANTS
N	* <td>Proposed Plan of Lot 92 on SP329589</td>	Proposed Plan of Lot 92 on SP329589
	121.6 121.6 121.6 121.6 121.6 121.6 121.4 121.6 121.6	Described as Part of Lots 95 on CA311434 and Lot 96 on SP225226 _{Locality:} ADARE
\backslash	122,4 122,4 122,6 122,6 122,4 122,4	Local Autority: LOCKYER VALLEY R. C.
		NOTE: Areas and dimensions are subject to survey and registration of the survey plan in the Department of Resources. The effective development permit for Reconfiguring a Lot (2 Lots into 145 Lots) for the allotments, being Minor Change to an Existing Approval – File Reference RL2022/2017.01, was approved by Lockyer Valley Regional Council on 1st August 2022.
	1/35,4 1/35,4 1/35,4 1/35,2 1/35,1 1/35,2 1/35,2 1/35,2 1/36,1 1/35,2 1/35,2 1/35,2 1/36,1 1/36,6 1/34,6 1/34,6 1/34,6 1/34,6 1/34,6 1/34,6 1/34,6 1/34,6 1/34,6 1/34,6 1/34,6 1/34,6 1/34,6 1/34,6 1/34,6 1/34,6 1/34,6 1/34,6	Existing Contours
	0.20 0.20 0.20 0.20	Scale @ A4Height Datum: RL 97.780m AHD1:600Origin: OPM100405
Scale 1:600 - Lengths are in Metres.	$\begin{array}{c ccccccccccccccccccccccccccccccccccc$	This plan has been prepared by B Planned andSurveyed P/L (ACN 607 422 293), CadastralSurveyor.Date: 06/02/2023
10 0 10 20 30	851 00 2.851 - A.851 - A.8551 - A.8551 - A.8551 - A.8551 - A.8	Plan Number: 001762_92_DP Rev B





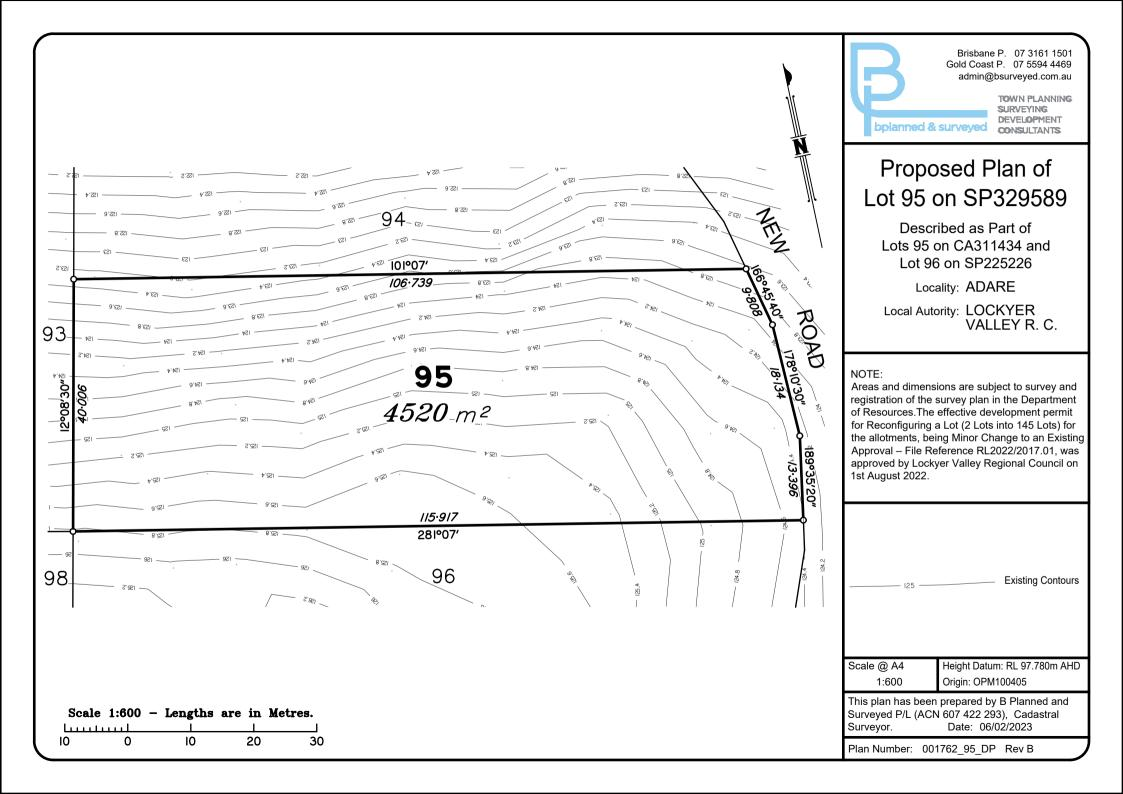
Proposed Plan of Lot 94 on SP329589 Described as Part of Lots 95 on CA311434 and Lot 96 on SP225226 Locality: ADARE Local Autority: LOCKYER VALLEY R. C. Areas and dimensions are subject to survey and registration of the survey plan in the Department of Resources. The effective development permit for Reconfiguring a Lot (2 Lots into 145 Lots) for the allotments, being Minor Change to an Existing Approval – File Reference RL2022/2017.01, was approved by Lockyer Valley Regional Council on

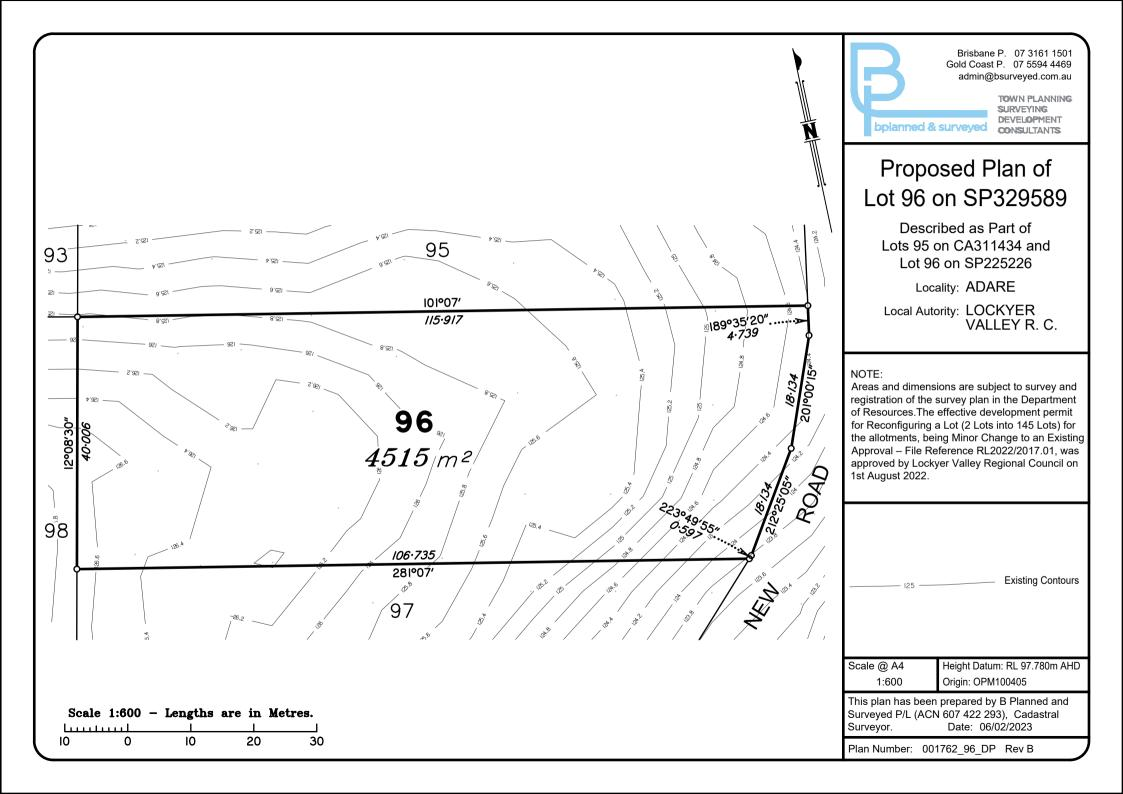
Brisbane P. 07 3161 1501 Gold Coast P. 07 5594 4469 admin@bsurveyed.com.au

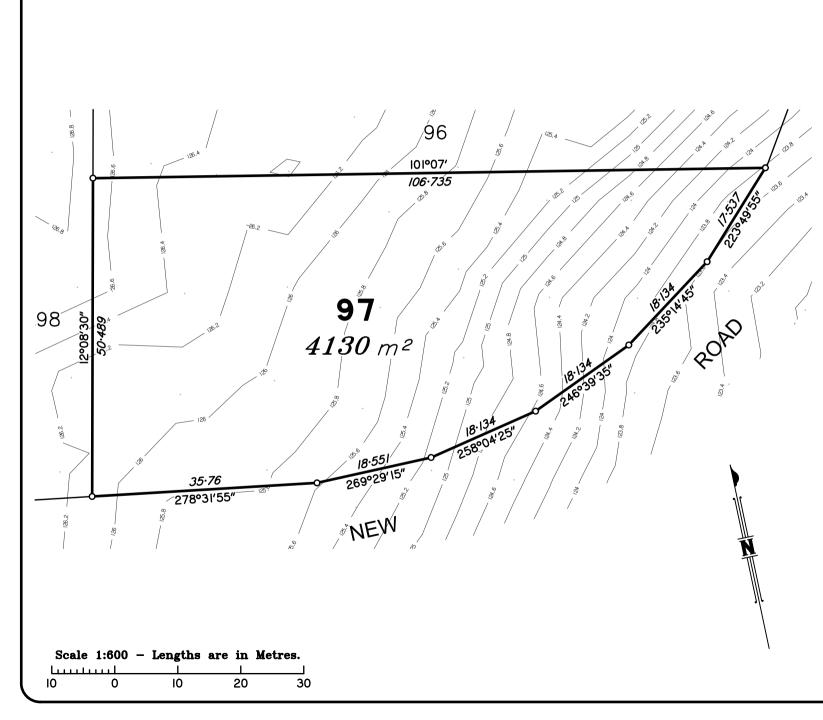
> TOWN PLANNING SURVEYING DEVELOPMENT

CONSULTANTS

125	Existing Contours	
Scale @ A4 1:600	Height Datum: RL 97.780m AHD Origin: OPM100405	
This plan has been prepared by B Planned andSurveyed P/L (ACN 607 422 293), CadastralSurveyor.Date: 06/02/2023		
Plan Number: 001762_94_DP Rev B		







bolanned & surveyed

Proposed Plan of Lot 97 on SP329589

Described as Part of Lots 95 on CA311434 and Lot 96 on SP225226

Locality: ADARE

Local Autority: LOCKYER VALLEY R. C.

NOTE:

Areas and dimensions are subject to survey and registration of the survey plan in the Department of Resources. The effective development permit for Reconfiguring a Lot (2 Lots into 145 Lots) for the allotments, being Minor Change to an Existing Approval – File Reference RL2022/2017.01, was approved by Lockyer Valley Regional Council on 1st August 2022.

125	Existing Contours	
Scale @ A4 1:600	Height Datum: RL 97.780m AHD Origin: OPM100405	
This plan has been prepared by B Planned and Surveyed P/L (ACN 607 422 293), Cadastral Surveyor. Date: 06/02/2023		
Plan Number: 001762_97_DP Rev B		

